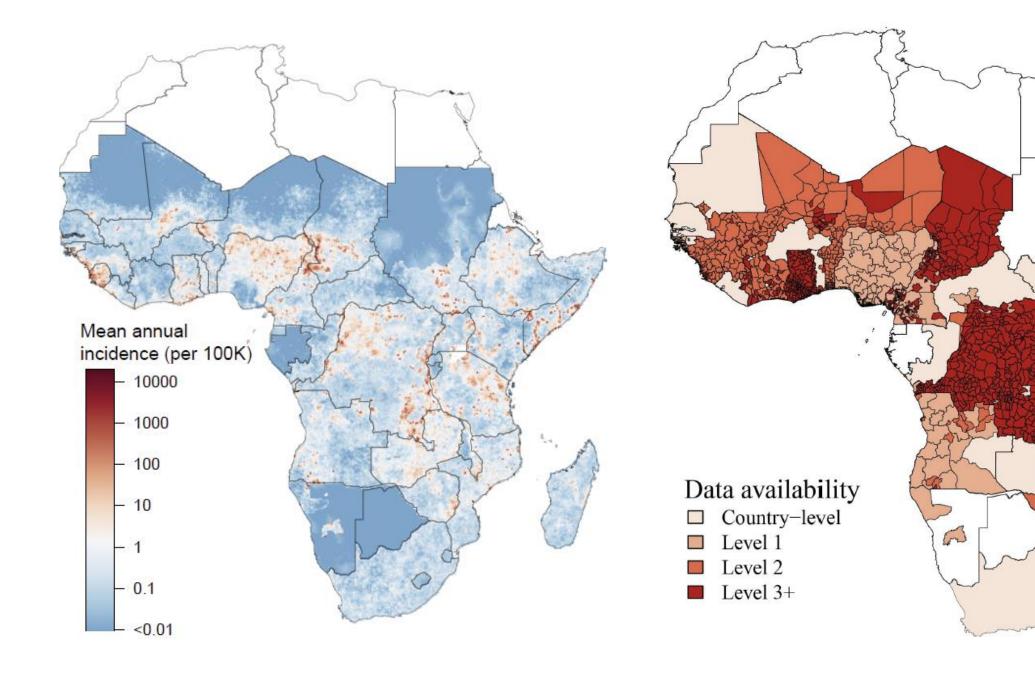
Tracking progress: global database for epi and lab data

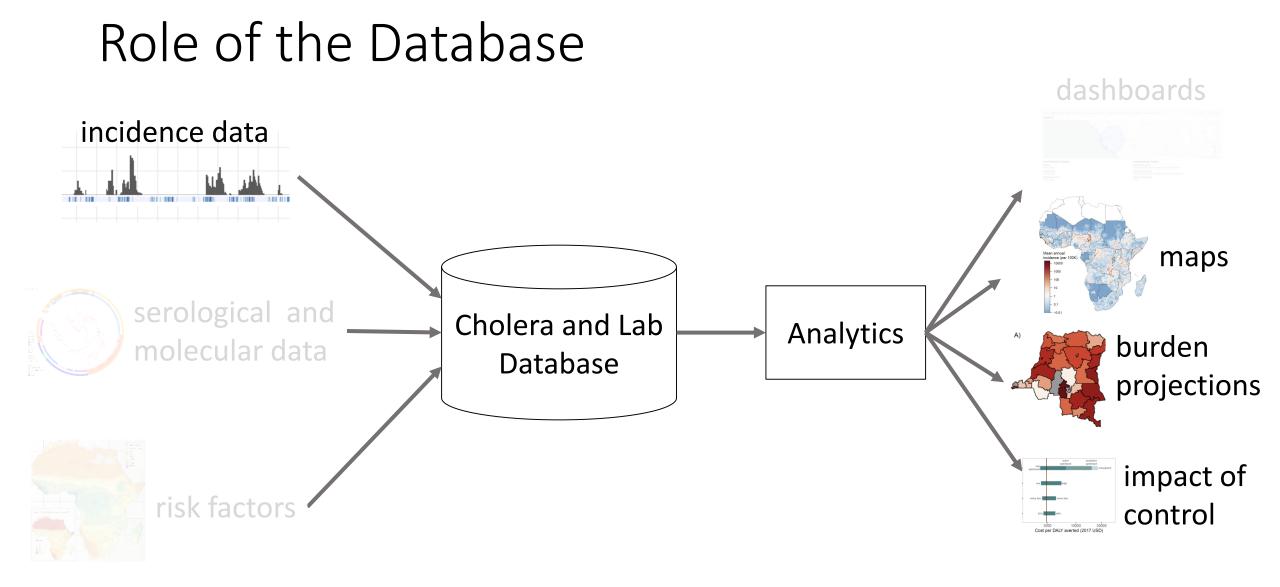
Justin Lessler and Elizabeth Lee for the

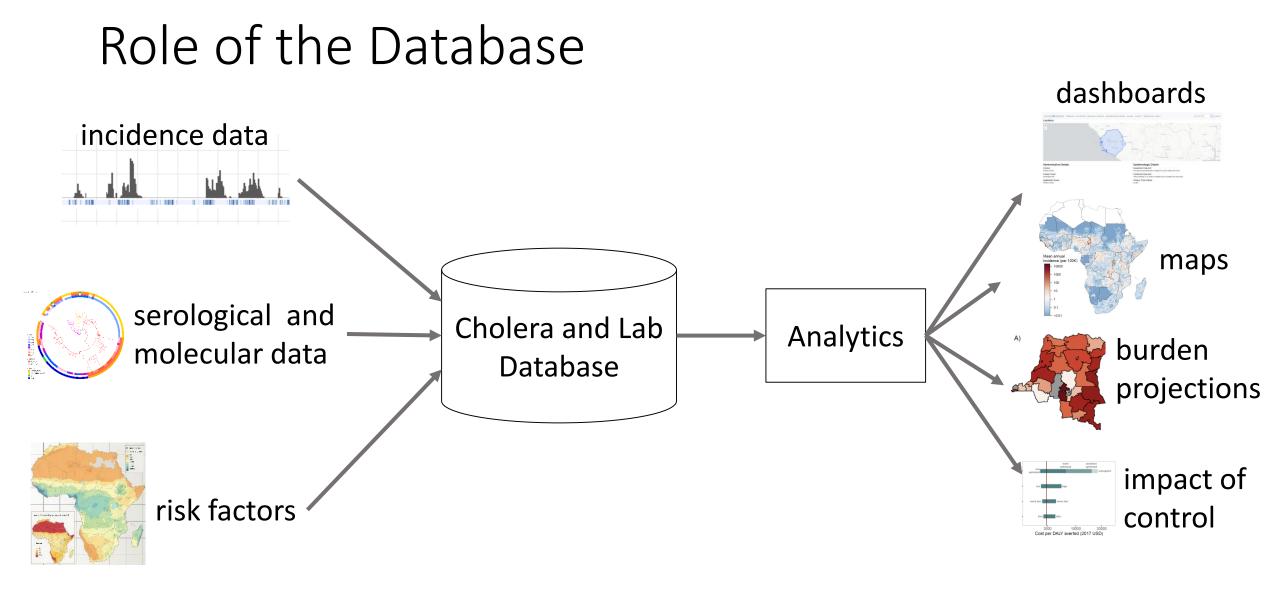
JHU Cholera Dynamics Team







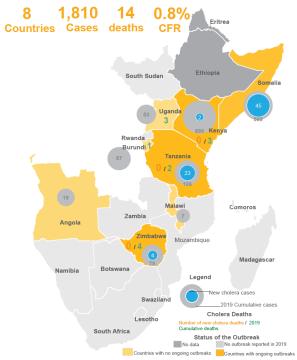




Sources of clinical surveillance data

- Ministries of Health (e.g., situation reports, linelists, DHIS, press releases, etc)
- Scientific research studies
- Media
- Regional summaries
- Reports from WHO, UNICEF, and others

Data come in many shapes and sizes



Sources: Ministries of Health and WHO



Published Date: 2019-05-09 12:55:05 Subject: PRO/EDR> Cholera, diarrhea & dysentery update (12): Africa, Asia Archive Number: 20190509.6460944

CHOLERA, DIARRHEA AND DYSENTERY UPDATE (12): AFRICA, ASIA

A ProMED-mail post http://www.promedmail.org ProMED-mail is a program of the

International Society for Infectious Diseases http://www.isid.org

In this update: Africa

[1] Cholera - Somalia: WHO
[2] Cholera - Zimbabwe
[3] Cholera - Mozambique (northern)
[4] Cholera - Kenya (Mandera County)
[5] Cholera - Kenya (Embu County)
Asia

[6] Cholera - Nepal (Kathmandu)

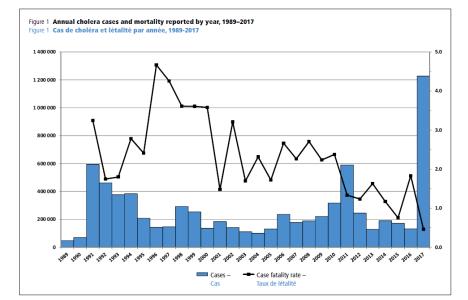
Outbreak update - Cholera in Somalia, 28 Apr 2019

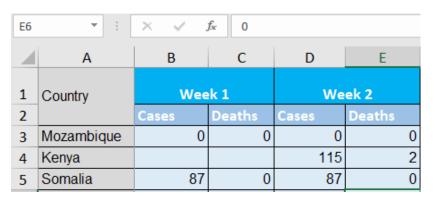
The Ministry of Health (Not) of Somalia has announced 36 new suspected cases of cholera, with no deaths, for epidemiological w reported between epidemiological weeks 1 and 7 due to closure of the main cholera treatment center, from which data is collecter the beginning of this outbrask in December 2017.

During the reporting period, cases occurred in 11 out of 17 districts in Banadir region, the worst affected district are Hodan (728) the cases (24) are children below 5 years of age.

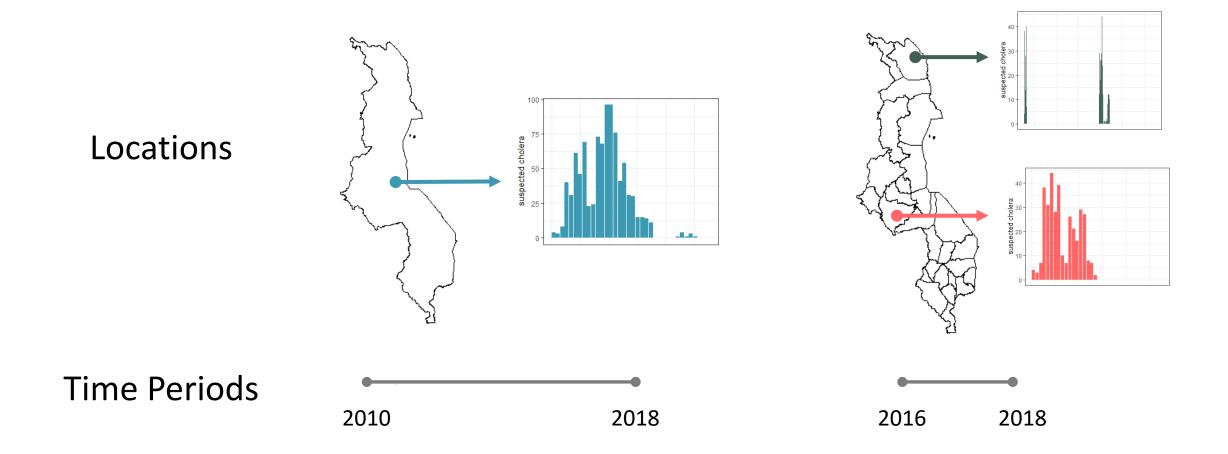
WHO, MoH, and partners have contained the cholera outbreak in the districts of Jubaland, Hirshabelle, and South West states foli (OCV) campaigns and other health interventions. However, active transmission is ongoing in 11 districts in Banadir -- Darkenly, D Bondere, Kahda, Kaaran, Waber, and Wata nabada).

Region – Région	Country – Pays	Total no. of cases, including imported cases/deaths – Nombre total de cas (incluant cas importés et décès)	Imported cases – Cas importés	Deaths – Décès	Case fatality rate (%)* – Taux de létalité (%)*
Africa – Afrique	Angola	828		43	5.2
	Benin – Bénin	11		0	0.0
	Burundi	399		0	0.0
	Chad – Tchad	1 266		86	6.8
	Democratic Republic of the Congo – République Démocratique du Congo	56 190		1 190	2.2
	Kenya	4 288		82	1.9
	Malawi	344		5	1.4



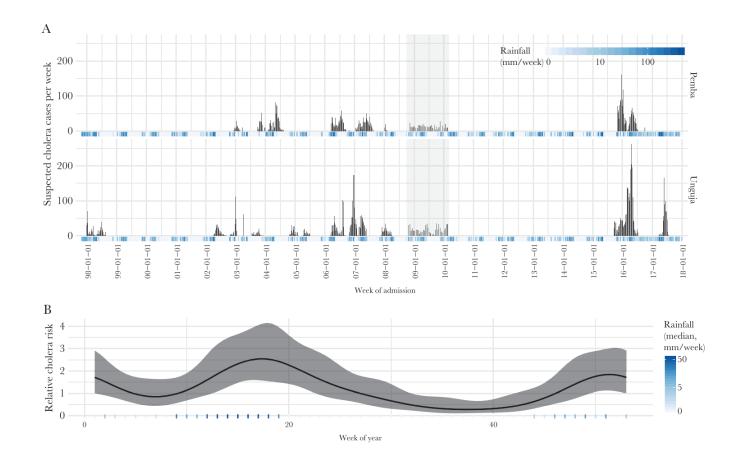


Data are linked to locations and time periods

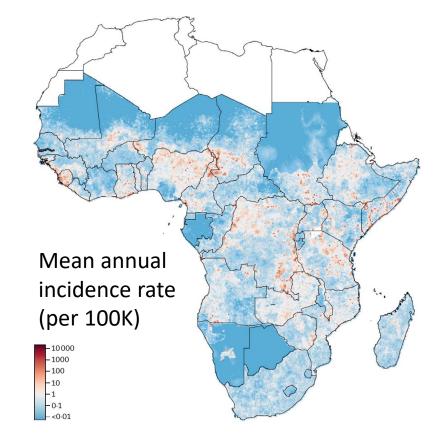


Standardized descriptions of cholera epidemiology

Temporal patterns



Spatial patterns



A look at the current state of the database

View information about a single location

AFR::MWI.Malawi					Edit Location	Add Location Pe
Name		Parent Location				
//alawi		AFR				
atitude						
13.5		Child Locations				
ongitude		AFR::MWI::MW-BA.Balaka				
34		AFR::MWI::MW-BL.Blantyre				
		AFR::MWI::MW-CK.Chikwaw AFR::MWI::MW-CR.Chiradzu				
Observation Collections		AFR::MWI::MW-CR.Chiradzu	iiu			
8		AFR::MWI::MW-DE.Dedza				
9		AFR::MWI::MW-DO.Dowa				
29		AFR::MWI::MW KR				
189		AFR::MWI::MW-KR.Karonga				
017		AFR::MWI::MW-KS.Kasungu				
0019		AFR::MWI::MW-LI.Lilongwe				
3020		AFR::MWI::MW-LK.Likoma				
3021 3024		AFR::MWI::MW-MC.Mchinji				
025		AFR::MWI::MW-MG.Mangoo				
3026		AFR::MWI::MW-MH.Maching	-			
0 <u>28</u>		AFR::MWI::MW-MU.Mulanje				
1029		AFR::MWI::MW-MW.Mwanz				
3030		AFR::MWI::MW-MZ.Mzimba				
031		AFR::MWI::MW-NB.Nkhata E AFR::MWI::MW-NE.Neno	Бау			
032		AFR::MWI::MW-NI.Ntchisi				
182		AFR::MWI::MW-NK.Nkhotak	ota			
5100		AFR::MWI::MW-NS.Nsanje				
5122		AFR::MWI::MW-NU.Ntcheu				
20350		AFR::MWI::MW-PH.Phalomb	e			
20360		AFR::MWI::MW-RU.Rumphi				
		AFR::MWI::MW-S				
		AFR::MWI::MW-SA.Salima				
		AFR::MWI::MW-TH.Thyolo				
		AFR::MWI::MW-ZO.Zomba				
		AFR::MWI::RefugeeCamps.R	efugee Car	mps		
		AFR::MWI::		Add Location		
ocation Periods						

Lusaka

flet | © OpenStreetMap © CartoDB

View information about a single source document

Observation Collection 329 Initial Data Entry Complete Edit Observation Collection Delete Observation Collection Location: AFR::MWI + **Epidemiologic Details**

Administrative Details Contact Suspected Case Def UNKNOWN Sean Moore Contact Email Confirmed Case Def smoore15@nd.edu Primary Time Criteria Application Owner CLINIC Elizabeth Lee Strains Public? Humanitarian Crisis? No IRB Protocol Reactive vaccination? Owner Yes Owner Email Previous vaccination? Yes MOU DSA Notes Source WHO Annual Cholera Reports Source URL http://apps.who.int/globalatlas/dataQuery/default.asp Source Notes Source Documents 04/10/2019 4:36 PM mwi_who_gho_wer.zip

CHOLERA DYNAMICS Dashboard Overview Data Observation Collections Add Observation Collection Workspace Locations Account - Release Notes Admin -

Notes

Start

End

3469

143279

Yes

Annual cases and deaths reported to WHO, excludes imported cases. Updated by Elizabeth Lee (elee154@jhu.edu). Added 2017 cases. Edited by Elizabeth Lee elee154@jhu.edu April 2019 2017 data comes from WER9338

Observation Properties 1973-01-01 2017-12-31 Deaths Suspected Cases

Go to OC UID

🖷 😡 Log out

View data from a single source document

Observations			Upload	Observations Edit Observations	Download Observations	Delete All Observation:
Location	♦ TL	¢ TR	Primary	Phantom	deaths	\$ sCh
AFR::MWI.Malawi	2016-01-01	2016-12-31	~		46	1792
AFR::MWI.Malawi	2015-01-01	2015-12-31	~		11	693
AFR::MWI.Malawi	2012-01-01	2012-12-31	~		2	187
AFR::MWI.Malawi	2011-01-01	2011-12-31	~		4	120
AFR::MWI.Malawi	2010-01-01	2010-12-31	~		17	1155
AFR::MWI.Malawi	2009-01-01	2009-12-31	~		125	5751
AFR::MWI.Malawi	2008-01-01	2008-12-31	~		26	831
AFR::MWI.Malawi	2007-01-01	2007-12-31	~		5	475
AFR::MWI.Malawi	2006-01-01	2006-12-31	~		55	4148
AFR::MWI.Malawi	2005-01-01	2005-12-31	~		11	1105
AFR::MWI.Malawi	2004-01-01	2004-12-31	~		4	675
AFR::MWI.Malawi	2003-01-01	2003-12-31	~		34	2736
AFR::MWI.Malawi	2002-01-01	2002-12-31	~		911	32618
AFR::MWI.Malawi	2001-01-01	2001-12-31	~		42	2395
AFR::MWI.Malawi	2000-01-01	2000-12-31	~		56	2391
AFR::MWI.Malawi	1999-01-01	1999-12-31	~		648	26508
AFR::MWI.Malawi	1998-01-01	1998-12-31	~		74	1745
AFR::MWI.Malawi	1997-01-01	1997-12-31	~		15	130
AFR::MWI.Malawi	1996-01-01	1996-12-31	~		0	1
AFR::MWI.Malawi	1995-01-01	1995-12-31	~		0	1
AFR::MWI.Malawi	1994-01-01	1994-12-31	~		11	107
AFR::MWI.Malawi	1993-01-01	1993-12-31	~		524	25193
AFR::MWI.Malawi	1992-01-01	1992-12-31	~		8	298
AFR::MWI.Malawi	1991-01-01	1991-12-31	~		245	8088
AFR::MWI.Malawi	1990-01-01	1990-12-31	~		481	13457

CHOLERA DYNAMICS Dashboard Overview Data Observation Collections Add Observation Collection Workspace Locations Account • Release Notes Admin • G

Go to OC UID 🛛 🖥 Go Log out

Observation Fields TL TR Primary Phantom deaths sCh

View information about all data available for a specific location and time period

Log Admin Go to OC UID Observation Dashboard Overview Add Observation Workspace Locations Account Release **CHOLERA DYNAMICS** Collections Collection Data -Notes -Go out **Observation Collections** Note: When multiple pages of results are present column sorting only affects the current page. Filters Created Date Updated Date UID ٥ Location Observation Count Observation Range WHO Region 329 AFR::MWI 34 1973-01-01 - 2017-12-31 01/25/2019 05/04/2019 AFR ISO-A1 3182 AFR::MWI 325 2000-11-01 - 2016-10-31 01/25/2019 02/22/2019 MWI 5100 1446 AFR::MWI 2015-02-01 - 2017-03-17 01/25/2019 02/22/2019 ISO-A2 L1 1289 5122 AFR::MWI 2000-11-01 - 2016-12-31 01/25/2019 04/08/2019 Application Owner 20350 997 05/13/2019 AFR::MWI 2012-07-15 - 2018-07-07 02/05/2019 504 20360 AFR::MWI 2017-11-20 - 2018-07-29 03/18/2019 05/08/2019 Contact Displaying all 6 Observation collection Minimum # of observations Maximum # of observations Earliest observation 01/01/2012 Latest observation Sort Order

Status

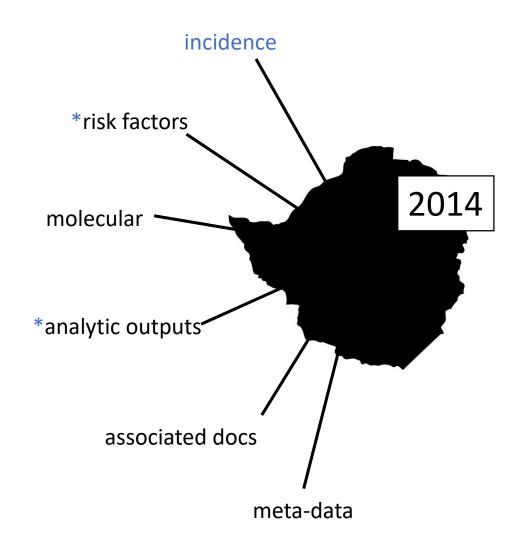
Options
Display Source
Display Contact

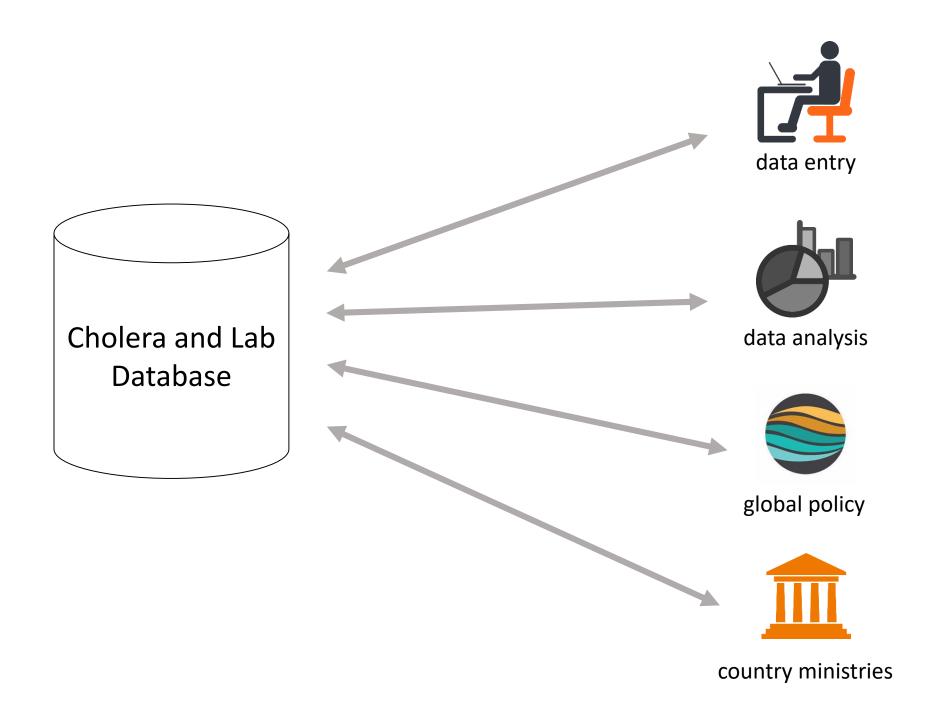
Update

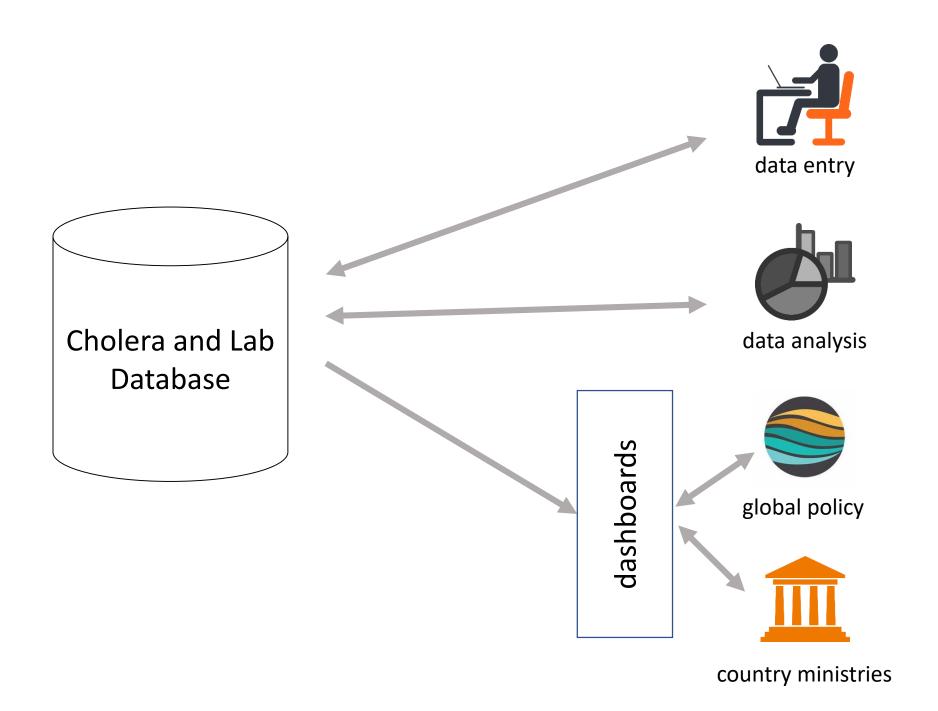
13 Clear Filters

Organizing principles

- All data is indexed by location periods.
 - A location (which may contain other locations)
 - A defined period of time
- Database is "weakly typed"
 - Few restrictions on the types of data that can be associated with location periods.
- Flexible access







Data Entry Users

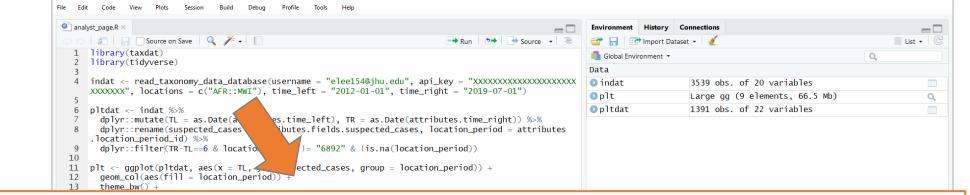


dit Observations							Back to	Observation
						Set A	Il Displayed Observations:	ot Primary
OC Location	Area	TL	TR	Primary?	Phantom?	deaths	sCh	Delet
AFR::MWI	▼ Add 🖏	2016-01-01	2016-12-31	×		46 🗸	1792 🗸	Delet
AFR::MWI	▼ Add ■	2015-01-01	2015-12-31	×		11 🗸	693 🗸	Delet
AFR::MWI	× Add 🖷	2012-01-01	2012-12-31	×	0	2	187 🗸	Delet
AFR::MWI	▼ Add ■	2011-01-01	2011-12-31	×	0	4	120 🗸	Delet
AFR::MWI	▼ Add ■	2010-01-01	2010-12-31	Ø	0	17 🗸	1155 🗸	Delet
AFR::MWI	▼ Add	> 2009-01-01	2009-12-31	×		125 🗸	5751 🗸	Delet
4 AFR::MWI	▼ Add	2008-01-01	2008-12-31	×	0	26	831 🗸	Delete
4 AFR::MWI	▼ Add	2007-01-01	2007-12-31	×	0	5 🗸	475	Delete
AFR::MWI	▼ Add	2006-01-01	2006-12-31	×.	0	55 🗸	4148	Delet
AFR::MWI	▼ Add	2005-01-01	2005-12-31	×		11 🗸	1105 🗸	Delet

Analysts

🔞 RStudio



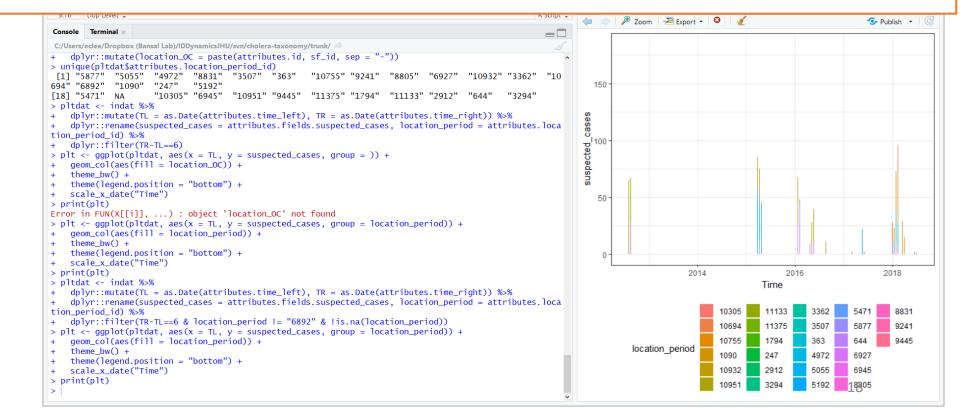


- 0

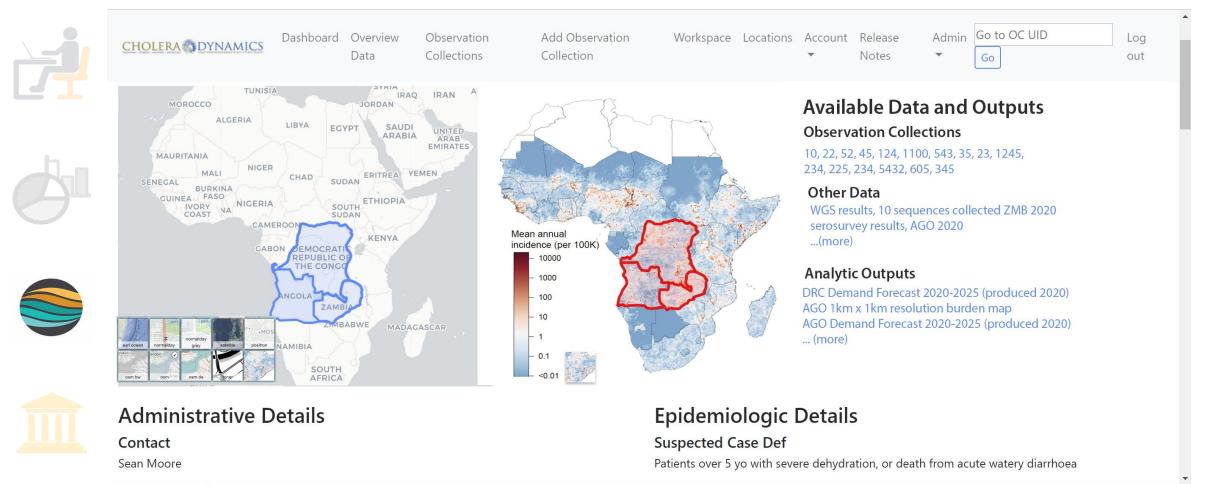




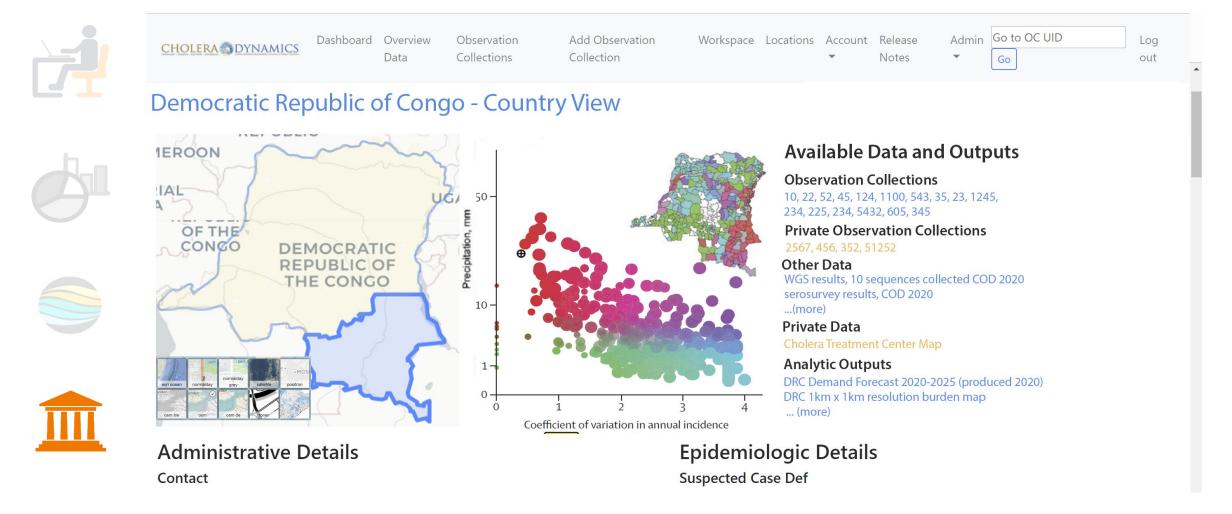




Global Context Users [mockup]



Country Context Users [mockup]



External Portals and Dashboards





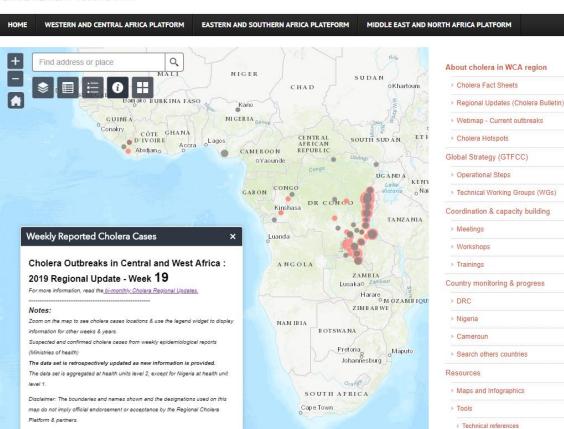




G request rec ICG Dash		0.0007-0					
Chole	ra						
2019							
	ipped by y	/ear		Target pop	ulation*		
2018	2019			2,122,14			
6,323,410	3,513,611						
No. of do	ses. 2019						
Requested	,						
	8,515,383						
Shipped	8,515,383 3,513,611						
Shipped	3,513,611						
	3,513,611						
Shipped	3,513,611		Status	Context	Doses shipped	Confirmed delivery date	Vaccination implemente d
Shipped Quick g	3,513,611 lance Request	ICG request receipt	Status	Context		delivery	implemente
Shipped Quick g	3,513,611 lance Request Number	ICG request receipt	Status	Context Humanitarian crisis		delivery	implemente
Shipped Quick g Country	3,513,611 lance Request Number	ICG request receipt date		Humanitarian	shipped	delivery date	implemente d
Shipped Quick g Country Mozambique	3,513,611 lance Request Number #1, 2019	ICG request receipt date	Approved	Humanitarian crisis Humanitarian	shipped 884,975	delivery date	implemente d
Shipped Quick g Country Mozambique Zimbabwe	3,513,611 lance Request Number #1, 2019 #2, 2019	ICG request receipt date MOH MOH WHO on behalf of	Approved Approved	Humanitarian crisis Humanitarian crisis Outbreak	shipped 884,975 975,646	delivery date	implemente d

Dashboard: International Coordinating Group (ICG)

on Vaccine Provision on cholera



CholeraPlatform

400mi

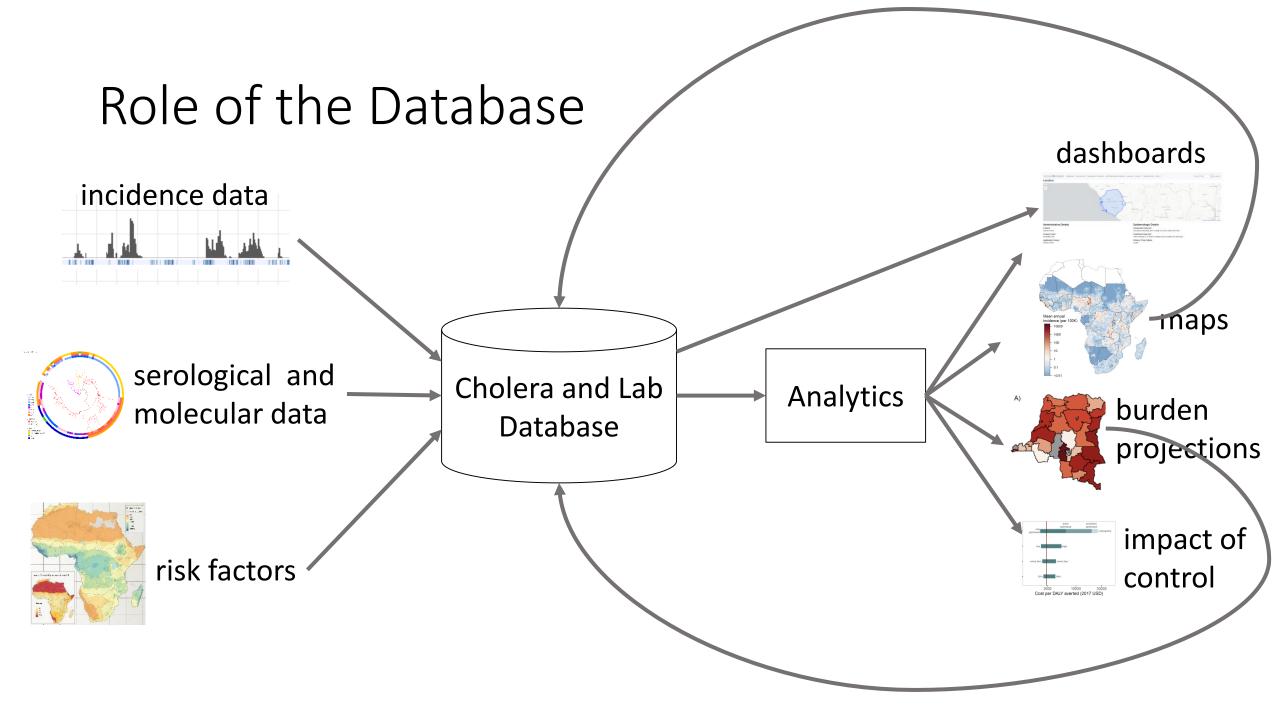
Practical Tools - IEC material

Publications

Esri, HERE, Garmin, FAO, NOAA, USGS

Regional Studies

Global Cholera Studies



Summary

- Currently the database...
 - ...contains incidence data from a variety of spatial scales
 - ... is targeted to support data entry and analytics
- Can be easily opened to *trusted* non JHU users
- Plans to extend to contain additional datatypes
 - lab data
 - risk-factors
- With GTFCC endorsement we can make interfaces for particular users
- Programmatic interface can allow database to provide information to independent dashboards, etc.